2022 MWDOC Board of Directors Redistricting

Adjustment of MWDOC Division Boundaries Pursuant To Elections Code

Municipal Water District of Orange County

January 19, 2022

1

Acronyms

- ACS- American Community Survey
- CDP- Census Designated Place
- CDR- Center for Demographic Research
- CVAP- Citizen Voting Age Population
- P.L. 94-171- Public Law 94-171
- ROV- Registrar of Voters
- SWDB- California Statewide Database

Redistricting Data & Existing Conditions

- Redistricting data sources:
 - U.S. Census Bureau 2020 Decennial Census Public Law 94-171 Redistricting Data
 - Citizen Voting Age Population (CVAP) from U.S. Census Bureau American Community Survey 2015-2019 5-Year Estimates
- MWDOC 2020 Population: 2,386,005
- Target Director Division Population = 340,858

Current Divisions Percent Spread: 24.22%

	Difference from Target 2020 Population	
Division	Number	Percent
1	-7,999	-2.35%
2	-30,932	-9.07%
3	-17,864	-5.24%
4	-8,017	-2.35%
5	51,637	15.15%
6	41,880	12.29%
7	-28,706	-8.42%

3

Redistricting Criteria

- The director divisions shall be nearly equal in population
- Consideration may be given to the following factors:
 - Topography
 - Geography
 - Cohesiveness, contiguity, integrity, and compactness of territory
 - Communities of interest
 - MWDOC Admin Code Article 2 page vi:

"It is the general policy of the Board to evaluate the division boundaries in coordination with the census data (every ten years) and to best maintain the District's "Community of Interest" as the member agency service areas (water providers as the primary guideline and keeping cities intact as to the greatest extent practicable)."

2022 Redistricting Plans

Plan	Overall Percent Spread	Viable?
6	6.33%	Yes
6A	8.49%	Yes
7A	7.50%	Yes
1	6.53%	Yes
2	7.22%	Yes
3	11.66%	No
4	14.22%	No
5	9.11%	Yes
7	8.32%	Yes

Percent spread is the difference between the smallest and largest divisions.

MWDOC Directors & Divisions





Division 2 Larry Dick



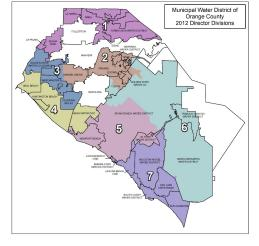


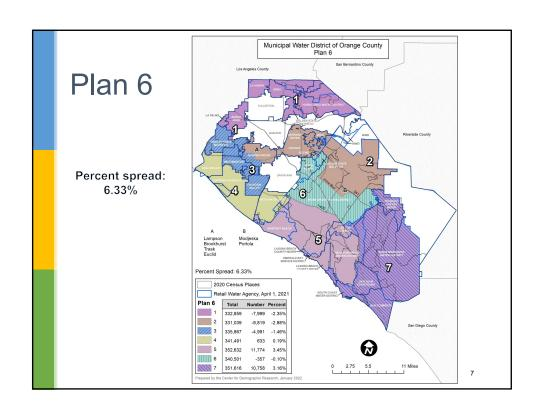


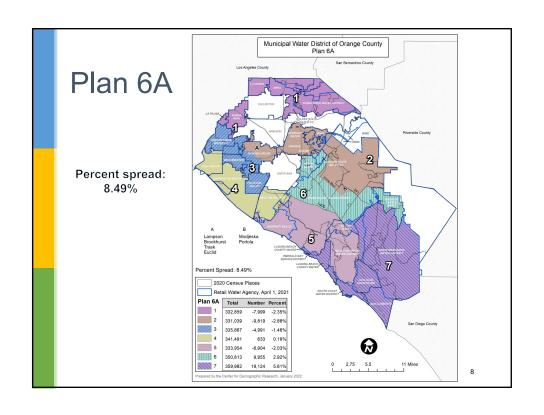
Division 5 Sat Tamaribuchi

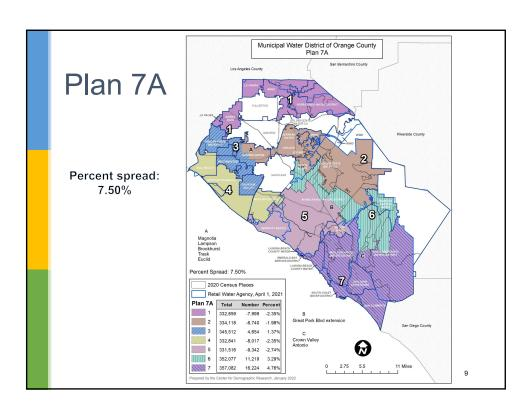












Timeline

- February 16, 2022- Board adoption of plan
- April 17, 2022- Deadline to adopt new division boundaries

